

©Ordnance Survey Ireland 2022/ OSI_NMA_273. All elevations are in metres and relate to OSi Geoid Model (OSGM02) Ma All Co-ordinates are in Irish Transverse Mercator Grid (ITM) as defined by OSi active GPS station Tallaght College (TLLG).



	Lea	end			
	-	ond			
1	Alignment	_	41dB		
	Cut 8		42dB		
75	Inclin		43dB		
~		ned Cut	44dB		
	Surfa	ce	45dB		
	Tunne Tunne	el	46dB		
	Viadu	ct	47dB		
	Statio	n Locations	48dB		
	Groundbor	ne Noise Contours	49dB		
	30dB		50dB		
CLO	31dB		51dB		
0	32dB		52dB		
	33dB		—— 53dB		
	34dB		54dB		
	35dB		55dB		
	36dB		56dB		
	37dB		57dB		
	38dB		58dB		
	39dB		59dB		
	40dB				
		1	~		
	-	7	Do	nabate	
		2		-17/	
		V	N.	18	
	-	M2	Ма	lahide)
	Sur		1	14	
1	3		67	1	
	1.2		4		1
	S			Lin	++++-A
			1	2 A	
	with a	to the total	XAM	Nº1	
	-	IN THE	Ref Area	$\langle \rangle$	
		Dub	lin 🔄		
	-1-111-0	HITTEL I	RE		
	20	1.	Ordnan	ce Survey Irel	and
			10.8	2	018
	P02 1/7/22	Final Issue			RH NC
	Rev. Date	Purpose of revis		Drawn Check'd R	ev'd Appr'd
		JA	COBS		
		ID	om		
	Client		••••		
	Gliont	— т			
		Bonneogr	ar Iompair Éireann		
	Project	Transport	Infrastructure Ireland		
	,	METI		NIZ	
	Drawing Title	F: 440.0			
		Figure 14.2 Gro	Boring Mac		n
			eet 2 of 7		
	Drawing Status				
			INAL		
	Scale @ A3 Jacobs No.	1:10,000 32108600			T SCALE
	Client No.				Rev
	Drawing No.	ML1-JAI-EIA-ROUT	_XX-DR-Y-1	4004	P02
	This docutes is	not to be used in whole in or	part other than for	the intended nume	-

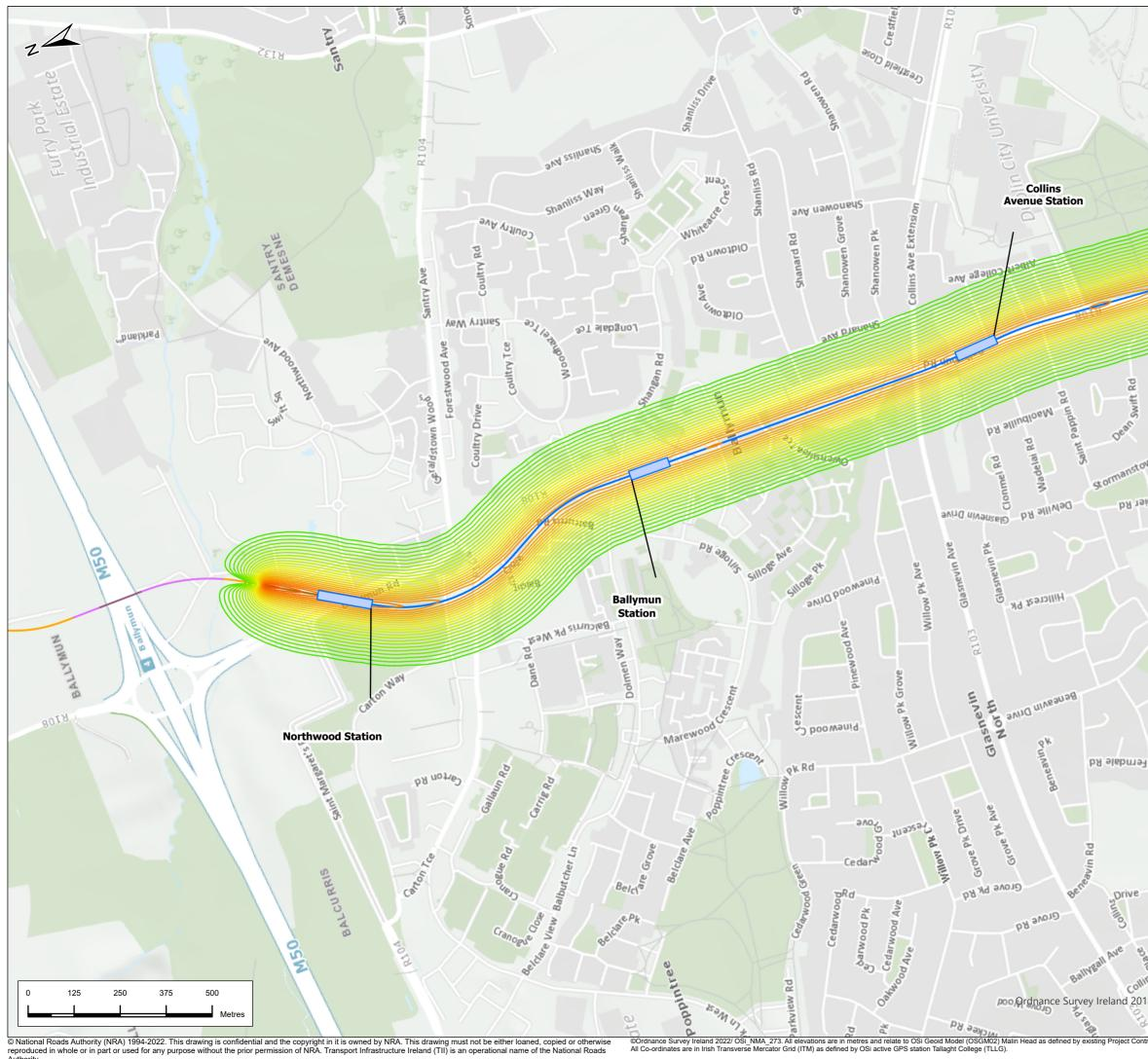
and project as defined on this drawing. Refer to the contract for full terms and conditions.



© National Roads Authority (NRA) 1994-2022. This drawing is confidential and the copyright in it is owned by NRA. This drawing must not be either loaned, copied or otherwise reproduced in whole or in part or used for any purpose without the prior permission of NRA. Transport Infrastructure Ireland (TII) is an operational name of the National Roads Authority.

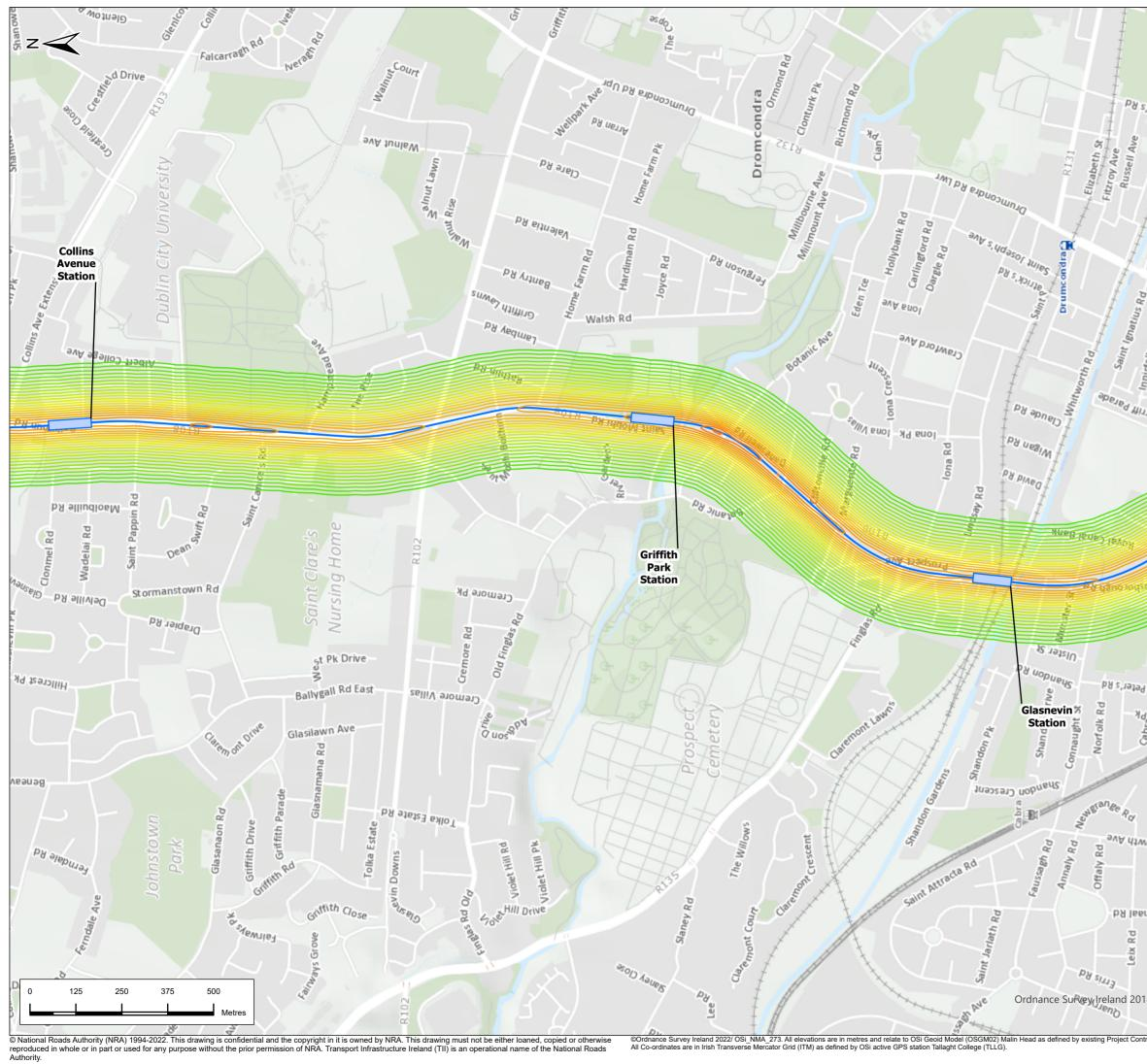
Gr	مما	end				
	-					
4	Alignme	nt		37dB		
	Cu	t & Cover		38dB		
	In	cline		39dB		
	Re	tained Cut		40dB		
	—— Su	rface		41dB		
1	Tu	nnel		42dB		
7	Via	aduct		43dB		
7	St	ation Locations		44dB		
	Groundb	orne Noise Contours		45dB		
	30	dB		46dB		
1	31	dB		47dB		
~ "	32	dB		48dB		
	33	dB		49dB		
puery		dB		50dB		
		dB		51dB		
		dB		52dB		
			10-1	5205		
BALLYNUW WORK			Drdnance S	urvey Ireland 2018	3	
D	P02 1/7/22 Rev. Date	Final Issue Purpose of revision	FND		NC Appr'd	
8019		JACO	BS			
	IDOM					
	Client	Bonneagar lompair Éire	ann Ireland			
	Project	METRO)LIN	IK		
	Drawing Title	Figure 14.2 Ground Tunnel Boring Sheet 3	g Machin			
	Drawing Status	FINAL				
	Scale @ A3 Jacobs No.	1:10,000 32108600		DO NOT SO	CALE	
	Client No.				Rev	
В	Drawing No.	ML1-JAI-EIA-ROUT_XX-E			P02	
		not to be used in whole in or part other defined on this drawing. Refer to the co			s.	

king\FIAR Drawings\CH 14 - Fig 14.2 Tunnel Boring Machin



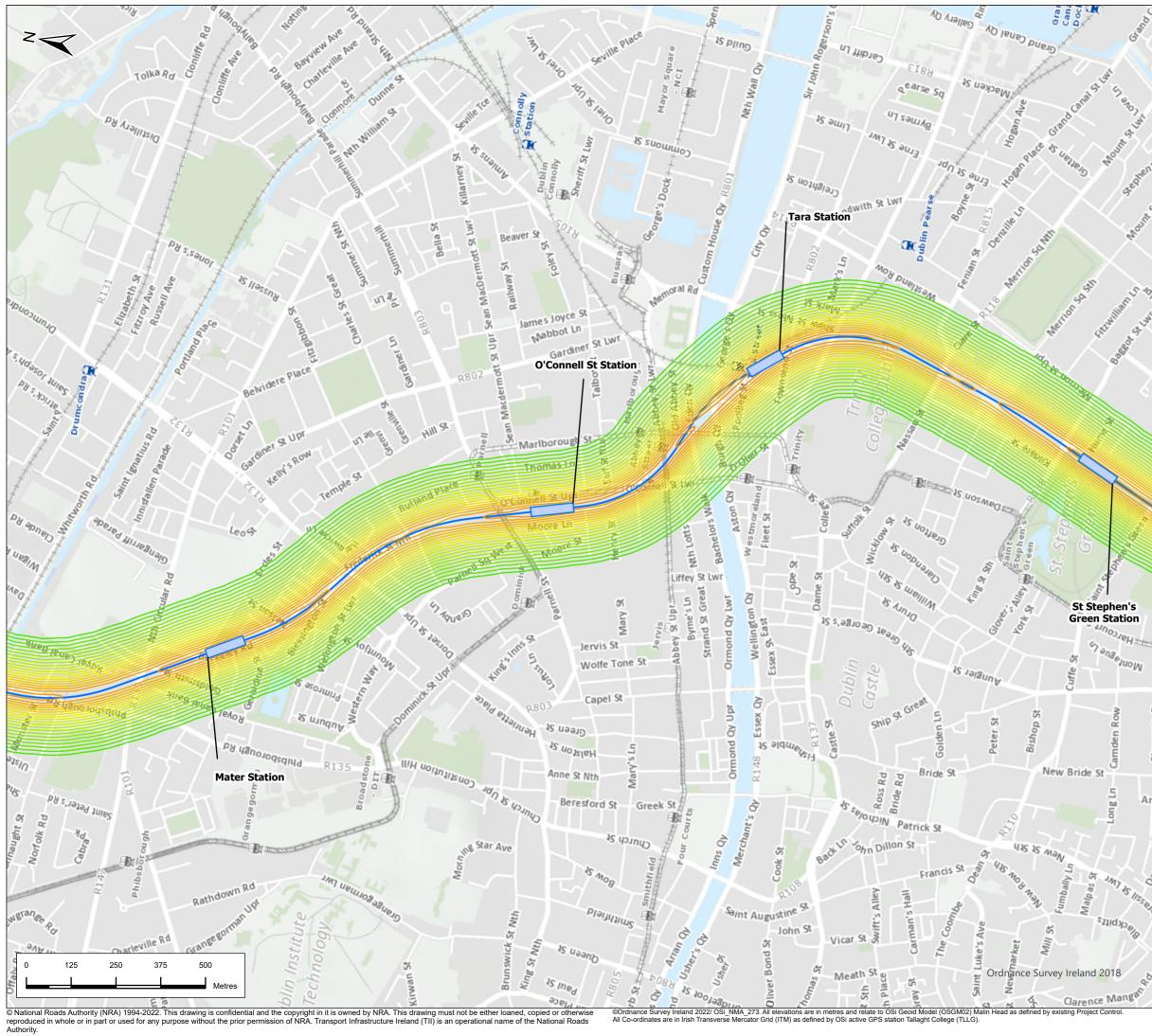
© National Roads Authority (NRA) 1994-2022. This drawing is confidential and the copyright in it is owned by NRA. This drawing must not be either loaned, copied or otherwise reproduced in whole or in part or used for any purpose without the prior permission of NRA. Transport Infrastructure Ireland (TII) is an operational name of the National Roads Authority.

	Lea	end					
	-			204	-		
P	Alignmer			- 38dl			
5		: & Cover		- 39dl			
. 1		line		- 40di			
A.		ained Cut		- 41di	3		
1.1	Sur	face		42dl	3		
1	Tur	nnel		- 43di	3		
0A	Via	duct		- 44di	3		
	Sta	tion Locations		4 5dI	3		
	Groundb	orne Noise Contours		- 46di	3		
	300	İΒ		- 47di	3		
	310	ΙB		- 48di	3		
	320	İB		- 49di	3		
	330	ΙB		- 50di	3		
5 2 2	340	IB		- 51di	3		
Can	350	İB		- 52di			
Saint Ca	360			- 53di			
Sa	370						
			~	- 54dl	5		
	4	7	Do	nal	bat	e	
Nn Rd			1 m				
NU		1 1 1 2 2 2 2 2 2 2 2 2 2 2 2 2 2 2 2 2	Ma	ilal	hid	е	
Drapi	so.	MZ /	1	1			
idend	3		1	t			
-	1.2		1	7			7
	"N		-	A	+ #1		_0
	K-HAT		at	6	1		3.3
		The second	X.	11			-
	4-1	Dubli	n				
	-110	HHAFT H	KC				
			Ordnan	ce Su	rvey l		
	/		5	-	A	2018	3
	P02 1/7/22	Final Issue		FND	RH	RH	NC
	Rev. Date	Purpose of revision		Drawn	Check'd	Rev'd	Appr'd
		JACO	DBS				
	IDOM						
	Client						
ave	Client						
ale /		Bonneagar lomp	air Éireann				
Ferndale Ave	Project	Transport Infrast	ructure Ireland				
Fe		METR	OL	Ν	Κ		
P							
Figure 14.2 Groundborne Noise from Tunnel Boring Machine Sheet 4 of 7							
a sal		Tunnel Bor		hine	•		
19		Shee	t 4 of 7				
	Drawing Status	FIN	AL				
old	Scale @ A3 Jacobs No.	1:10,000 32108600				IOT SC	JALE
ns	Client No. Drawing No.						Rev
18		ML1-JAI-EIA-ROUT_X	X-DR-Y-1	4006			P02
This drawing is not to be used in whole in or part other than for the intended purpose and project as defined on this drawing. Refer to the contract for full terms and condit						s.	
		-					



©Ordnance Survey Ireland 2022/ OSi_NMA_273. All elevations are in metres and relate to OSi Geoid Model (OSGM02) M All Co-ordinates are in Irish Transverse Mercator Grid (ITM) as defined by OSi active GPS station Tallaght College (TLLG).

	Leger	nd			
	Alignment			37dB	
	Cut & C	Cover		38dB	
s,sauor	Incline			39dB	
Ŧ	Retaine	ed Cut		40dB	
Ŧ	Surface	2		41dB	
1 a	—— Tunnel			42dB	
d Pl	Viaduct	:		43dB	
Portiand Plas	Station	Locations		44dB	
P	Groundborn	e Noise Conto	urs —	45dB	
<i>⊢ -</i> _	30dB			46dB	
5514	31dB			47dB	
te	32dB			48dB	
arac	33dB			49dB	
unistallen Parade	34dB			50dB	
nısfa	35dB			51dB	
	36dB			52dB	
Clenear	P02 1/7/22	Bialise	Mala 1	20)18
1	Rev. Date	Purpose of revision	n Drav	vn Check'd Rev	/'d Appr'd
abra		JAC	OBS		
147		IDO	mc		
н	Client	Bonnesger In Transport Int	ompair Éireann rastructure Ireland		
Dot	Project	METR	ROLIN	ίK	
wi	Drawing Title Fi		undborne No oring Machir eet 5 of 7	bise from Ne	
	Drawing Status	FI	NAL		
		10,000		DO NOT	SCALE
bra Rd	Client No.	.1-JAI-EIA-ROUT_	_XX-DR-Y-1400	7	Rev P02
Ca		be used in whole in or pa d on this drawing. Refer to			•
	and project as deillie	a on ano arawing. relef (



or Grid (ITM) as defined by OSi active GPS station Tallaght College (TLLC

Legend	
--------	--

É


a

set

20

5

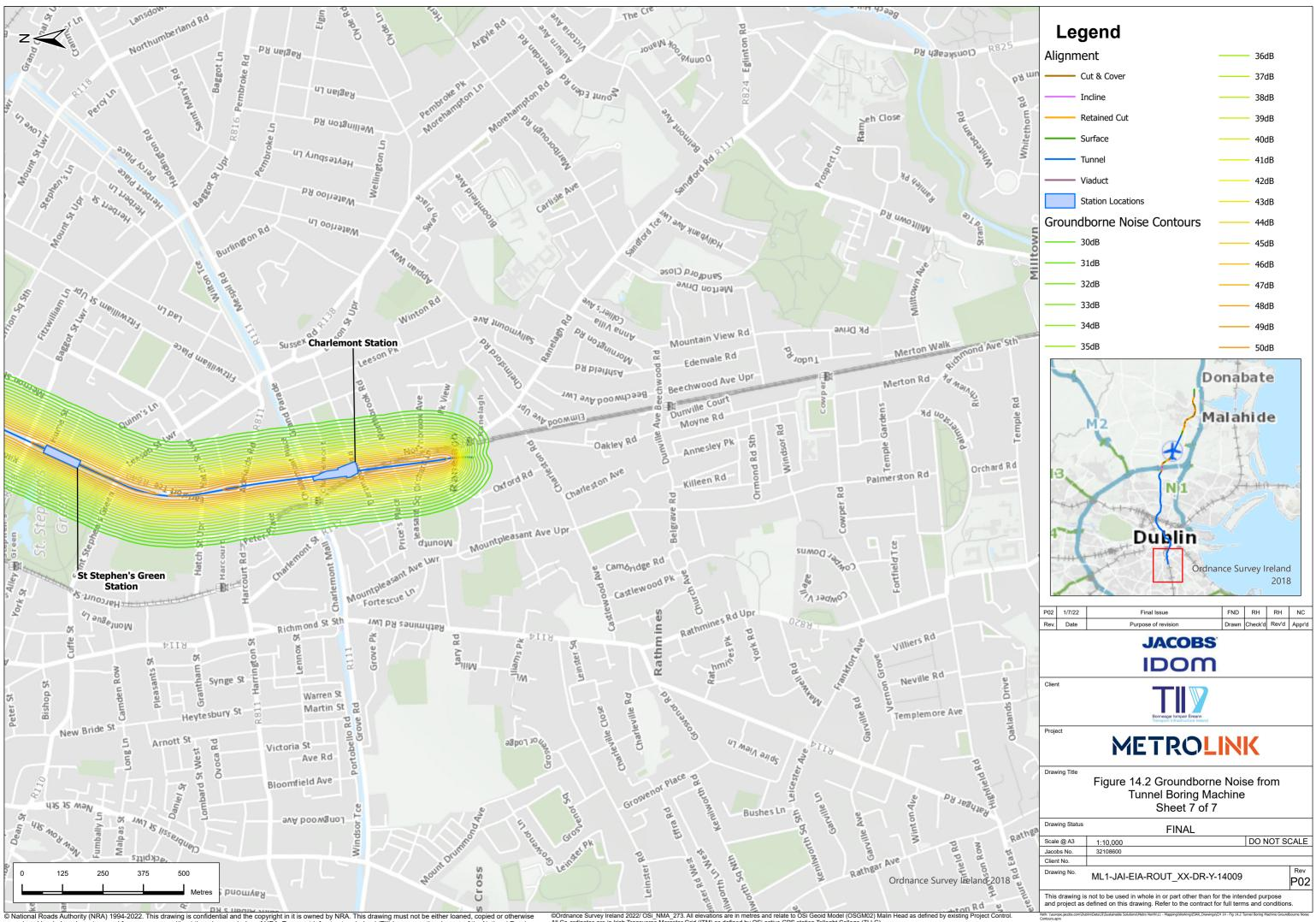
3





	Rev.	Date	Purpose of revision	Drawn	Check'd	Rev'd	Appr'd
8			JACOBS				
			IDOM				
a	Clien	nt	Borneager Iompail Ereann Trateport Hintersructure Ineand				
7	Proje	ect	METROL	N	K		
5 0.	Draw	ving Title	Figure 14.2 Groundborne Tunnel Boring Mac Sheet 6 of 7			om	
- CP							

	Drawing Status	FINAL		
Pela	Scale @ A3	1:10,000	DO NOT SO	CALE
~	Jacobs No.	32108600		
\sum	Client No.			
Ra	Drawing No.	ML1-JAI-EIA-ROUT_XX-DR-Y-14008		Rev P02
ngar		not to be used in whole in or part other than for the inten defined on this drawing. Refer to the contract for full term		s.



© National Roads Authority (NRA) 1994-2022. This drawing is confidential and the copyright in it is owned by NRA. This drawing must not be either loaned, copied or otherwise reproduced in whole or in part or used for any purpose without the prior permission of NRA. Transport Infrastructure Ireland (TII) is an operational name of the National Roads Authority.

All Co-ordinates are in Irish Transverse Mercator Grid (ITM) as defined by OSi active GPS station Tallaght College (TLLG).